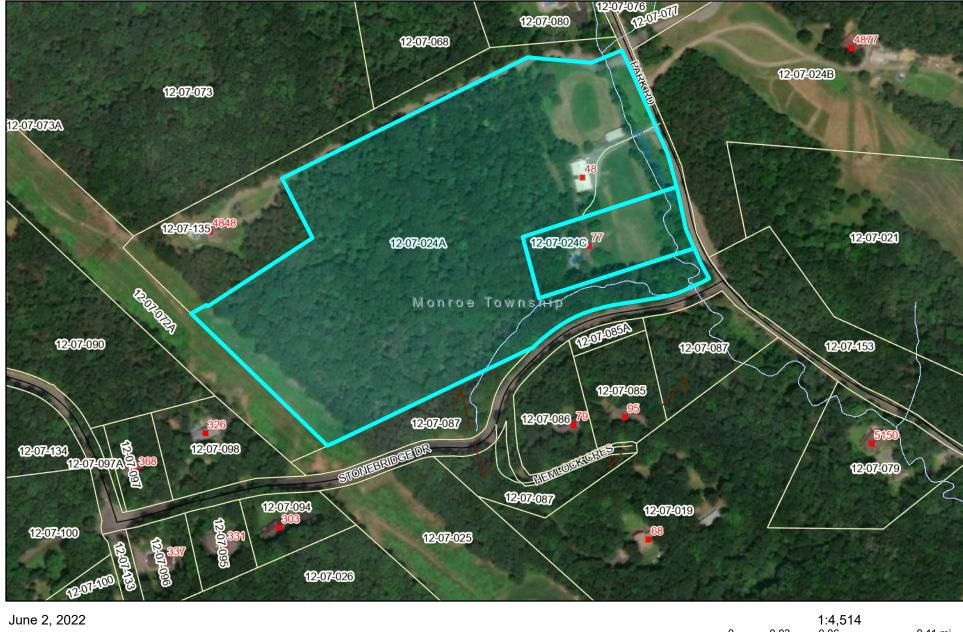
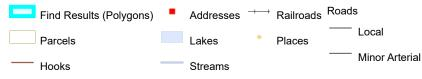

Snyder County







Source: Esri, Maxar, Earthstar Geographics, and the GIS User Community

Snyder County GIS Copyright 2020